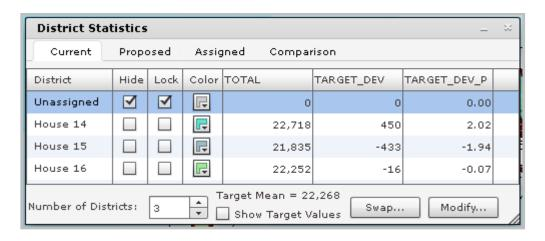
HAWAII REAPPORTIONMENT COMMISSION

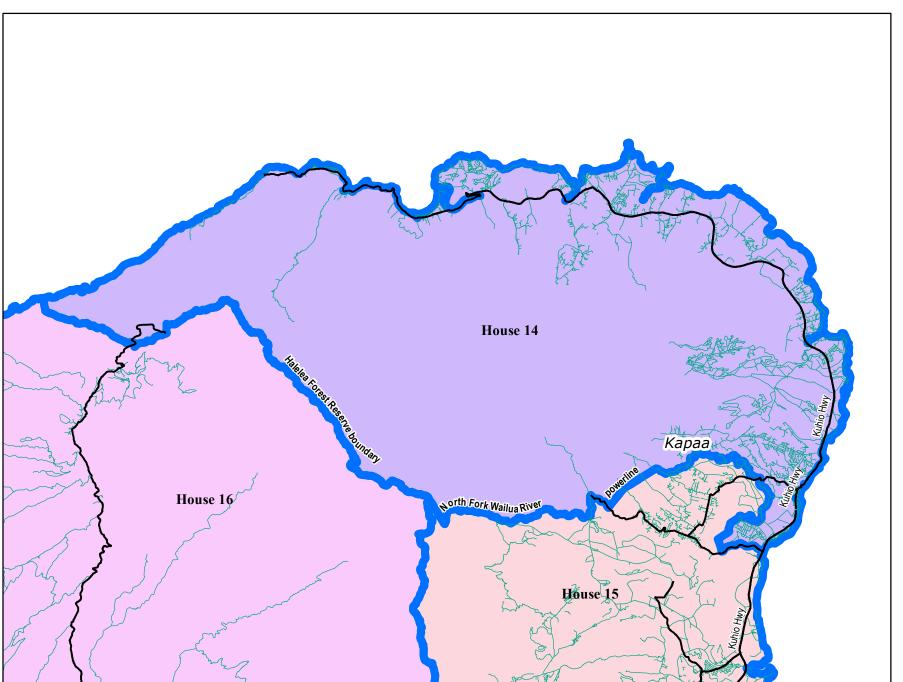
PROPOSED PLAN: KAUAI HOUSE (15 Feb)

Plan:Kauai HousePlan Deviation:3.96%Districts:three (House 14 - 16)highest deviation:2.02%Target Population:22,268 per districtlowest deviation:-1.94%





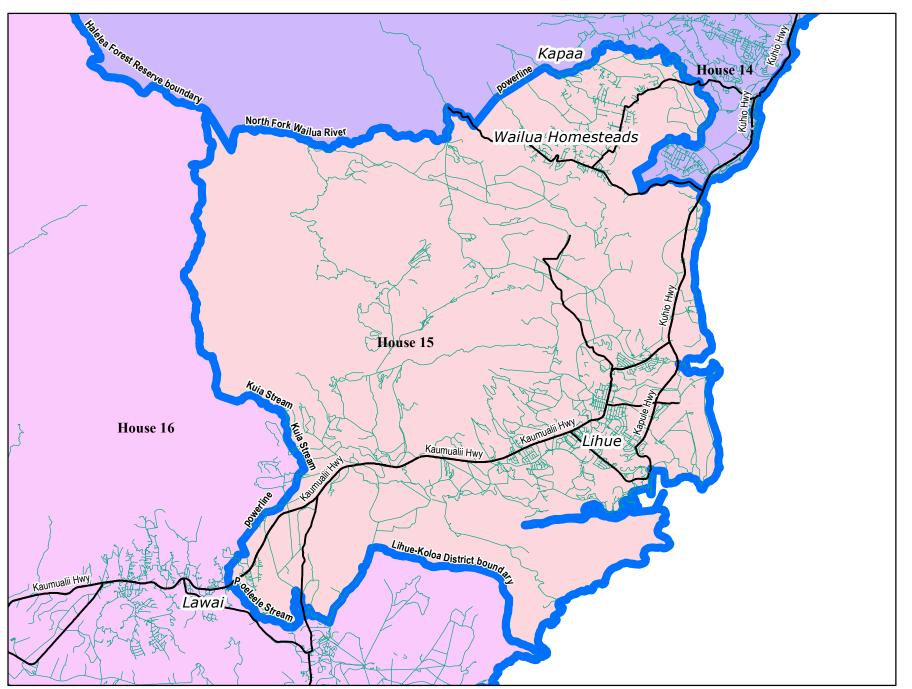
H16 includes West Kauai, Niihau and Kaula



14TH REPRESENTATIVE DISTRICT: That portion of the island of Kauai for convenience herein referred to as Haena, Hanalei, Princeville, Kilauea, Anahola, Kealia, Kawaihau and Kapaa, more particularly described as follows:

Beginning at the intersection of Hanalei - Waimea District boundary and Kauai shoreline and running:

- (1) Easterly along said shoreline to Kuhio Highway;
- (2) Northeasterly along said highway to Kuamoo Road;
- (3) Westerly along said road to Opaekaa Stream;
- (4) Westerly along said stream to Wailua River State Park boundary extension;
- (5) Northerly along said boundary extension to Wailua River State Park boundary;
- (6) Northerly along said boundary to Nonou Forest Reserve boundary;
- (7) Northeasterly along said boundary to Mountain Trl;
- (8) Easterly along said trail to Olohena Land Division boundary;
- (9) Easterly along said boundary to Boundary between Wailua Homesteads CDP and Wailua CDP:
- (10) Northeasterly along said boundary to Konohiki Stream;
- (11) Southeasterly along said stream to unnamed hydrographic feature;
- (12) Easterly along said hydrologic feature(s) to unnamed road;
- (13) Northerly along said road(s) to Kapaa Bypass Road;
- (14) Northeasterly along said road to unnamed road;
- (15) Northwesterly along said road to Olohena Road;
- (16) Northwesterly along said road to Haul Cane Road;
- (17) Northwesterly along said road to unnamed road;
- (18) Easterly along said road to unnamed hydrographic feature;
- (19) Northwesterly along said hydrologic feature to Unnamed feature(s) from existing boundary;
- (20) Southerly along said boundary to unnamed hydrographic feature;
- (21) Westerly along said hydrologic feature(s) to Kainahola Road;
- (22) Southerly along said road to Waipouli Road;
- (23) Westerly along said road to Olohena Road;
- (24) Northwesterly along said road to powerline;
- (25) Southwesterly along said powerline to Kuamoo Road;
- (26) Northwesterly along said road to unnamed road;
- (27) Southerly along said road(s) to North Fork Wailua River;
- (28) Westerly along said river to Mamalahoa Forest Resv boundary;
- (29) Westerly along said boundary to North Fork Wailua River;
- (30) Westerly along said river to North Fork Wailua River extension;
- (31) Northwesterly along said extension to Halelea Forest Reserve boundary;
- (32) Northwesterly along said boundary to Hono O Na Pali Natural Area Reserve boundary;
- (33) Westerly along said boundary to Na Pali Kona Forest Reserve boundary;
- (34) Westerly along said boundary to Hanalei Waimea District boundary;
- (35) Westerly along said boundary to point of beginning.



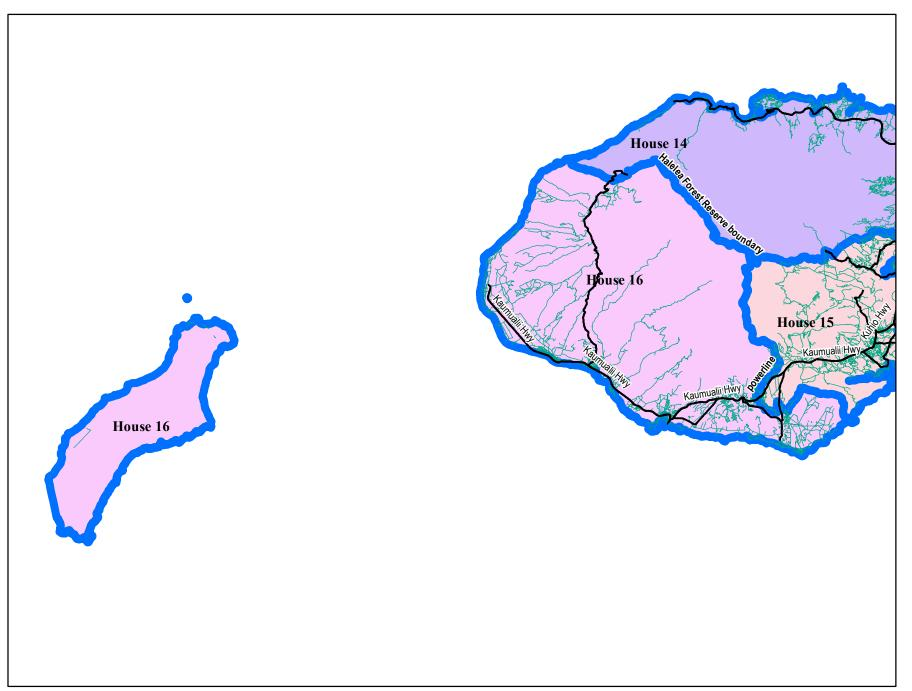


15TH REPRESENTATIVE DISTRICT: That portion of the island of Kauai for convenience herein referred to as Waipouli, Wailua, Hanamaulu, Lihue, Puhi and a portion of Omao, more particularly described as follows:

Beginning at the intersection of Kuhio Highway and Kauai shoreline and running:

- (1) Southerly along said shoreline to Lihue-Koloa District boundary;
- (2) Northwesterly along said boundary to Haul Cave Road;
- (3) Southwesterly along said road to unnamed road;
- (4) Southwesterly along said road to Knudson Road;
- (5) Southwesterly along said road to unnamed road;
- (6) Northwesterly along said road(s) to W Gate (road);
- (7) Southwesterly along said road to Maluhia Road;
- (8) Northerly along said road to unnamed road;
- (9) Northwesterly along said road to Mauka Ditch;
- (10) Southerly along said ditch to Pia Mill Reservoir shoreline;
- (11) Southerly along said shoreline to Pia Mill Ditch;
- (12) Southerly along said ditch to unnamed road;
- (13) Northwesterly along said road to Poeleele Stream;
- (14) Northwesterly along said stream to unnamed road;
- (15) Northwesterly along said road to Kaumualii Highway;
- (16) Southwesterly along said highway to Lawai CDP boundary;
- (17) Northerly along said boundary to powerline;
- (18) Northeasterly along said powerline to Kuia Stream;
- (19) Northwesterly along said stream to Unnamed feature(s) from existing boundary;
- (20) Northerly along said boundary to Kuia Stream;
- (21) Northwesterly along said stream to unnamed hydrographic feature;
- (22) Southwesterly along said hydrologic feature to Boundary between Eleele-Kalaheo CCD and Puhi-Hanamaulu CCD;
- (23) Westerly along said boundary to Lihue-Koloa Forest Reserve boundary;
- (24) Northerly along said boundary to North Fork Wailua River extension;
- (25) Southeasterly along said extension to North Fork Wailua River;
- (26) Easterly along said river to Mamalahoa Forest Resy boundary;
- (27) Easterly along said boundary to North Fork Wailua River;
- (28) Easterly along said river to unnamed road;
- (29) Northerly along said road(s) to Kuamoo Road;
- (30) Southeasterly along said road to powerline;
- (31) Northeasterly along said powerline to Olohena Road;
- (32) Southeasterly along said road to Waipouli Road;
- (33) Easterly along said road to Kainahola Road;
- (34) Northerly along said road to unnamed hydrographic feature;
- (35) Easterly along said hydrologic feature(s) to Unnamed feature(s) from existing boundary;
- (36) Northerly along said boundary to unnamed hydrographic feature;
- (37) Southeasterly along said hydrologic feature to unnamed road;
- (38) Westerly along said road to Haul Cane Road;
- (39) Southeasterly along said road to Olohena Road;
- (40) Southeasterly along said road to unnamed road;

- (41) Southeasterly along said road to Kapaa Bypass Road;
- (42) Southwesterly along said road to unnamed road;
- (43) Southerly along said road(s) to unnamed hydrographic feature;
- (44) Westerly along said hydrologic feature(s) to Konohiki Stream;
- (45) Northwesterly along said stream to Boundary between Wailua Homesteads CDP and Wailua CDP;
- (46) Southwesterly along said boundary to Olohena Land Division boundary;
- (47) Westerly along said boundary to Mountain Trl;
- (48) Westerly along said trail to Nonou Forest Reserve boundary;
- (49) Southwesterly along said boundary to Wailua River State Park boundary;
- (50) Southerly along said boundary to Wailua River State Park boundary extension;
- (51) Southerly along said boundary extension to Opaekaa Stream;
- (52) Easterly along said stream to Kuamoo Road;
- (53) Easterly along said road to Kuhio Highway;
- (54) Southwesterly along said highway to point of beginning.



16TH REPRESENTATIVE DISTRICT: Includes Niihau, Lehua, Kaula and that portion of the island of Kauai for convenience herein referred to as portion of Omao, Koloa, Poipu, Lawai, Kalaheo, Numila, Eleele, Port Allen, Hanapepe, Kaumakani, Pakala, Waimea, Kekaha, Mana and Kokee, more particularly described as follows:

Beginning at the intersection of Kauai shoreline and Hanalei - Waimea District boundary and running:

- (1) Easterly along said boundary to Na Pali Kona Forest Reserve boundary;
- (2) Easterly along said boundary to Hono O Na Pali Natural Area Reserve boundary;
- (3) Easterly along said boundary to Halelea Forest Reserve boundary;
- (4) Southeasterly along said boundary to Lihue-Koloa Forest Reserve boundary;
- (5) Southerly along said boundary to Boundary between Eleele-Kalaheo CCD and Puhi-Hanamaulu CCD;
- (6) Easterly along said boundary to unnamed hydrographic feature;
- (7) Northeasterly along said hydrologic feature to Kuia Stream;
- (8) Southeasterly along said stream to Unnamed feature(s) from existing boundary;
- (9) Southerly along said boundary to Kuia Stream;
- (10) Southeasterly along said stream to powerline;
- (11) Southwesterly along said powerline to Lawai CDP boundary;
- (12) Southerly along said boundary to Kaumualii Highway;
- (13) Northeasterly along said highway to unnamed road;
- (14) Southeasterly along said road to Poeleele Stream;
- (15) Southeasterly along said stream to unnamed road;
- (16) Southeasterly along said road to Pia Mill Ditch;
- (17) Northerly along said ditch to Pia Mill Reservoir shoreline;
- (18) Northerly along said shoreline to Mauka Ditch;
- (19) Northerly along said ditch to unnamed road;
- (20) Southeasterly along said road to Maluhia Road;
- (21) Southerly along said road to W Gate (road);
- (22) Northeasterly along said road to unnamed road;
- (23) Southeasterly along said road(s) to Knudson Road;
- (24) Northeasterly along said road to unnamed road;
- (25) Northeasterly along said road to Haul Cave Road;
- (26) Northeasterly along said road to Lihue-Koloa District boundary;
- (27) Southeasterly along said boundary to Kauai shoreline;
- (28) Northwesterly along said shoreline to point of beginning.